WELCOME!

Burnside Gorge Community Conversation































What is a Local Area Plan?































Why a local area plan?



























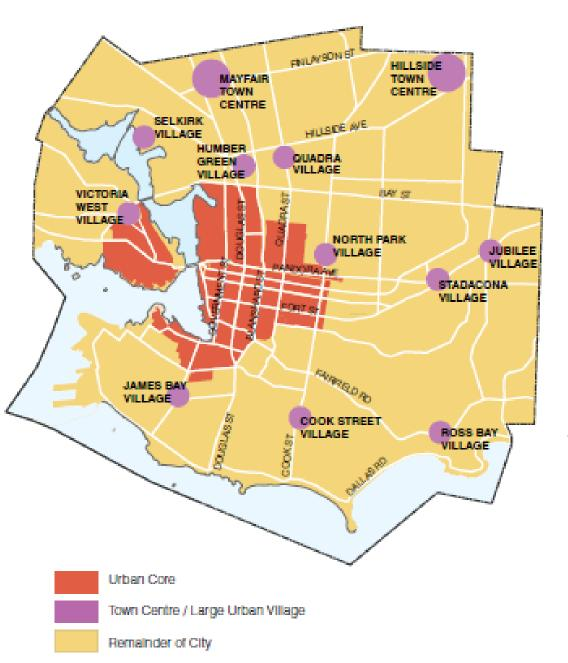



















Urban Core

- > 50% of population growth
- approximately 10,000 new people by 2041

Town Centres and Large Urban Villages

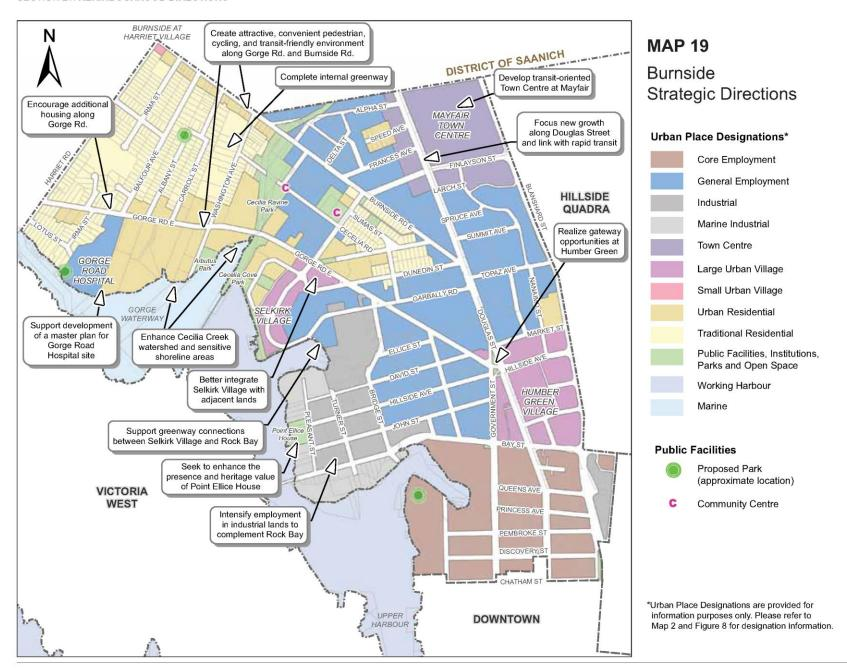
(including areas within close walking distance)

- 40% of population growth
- approximately 8,000 new people by 2041

Remainder of City

- > 10% of population growth
- approximately 2,000 new people by 2041





Key objectives

- ☐ Growth in/near urban villages, town centres, and along corridors
- □ Rapid Transit along Douglas Street
- Employment lands and working harbour
- □ Range of transportation choices
- Inclusive, livable communities























Villages, corridors and districts District of Saanich City of Victoria Tolmie Avenu Gorge Hillside Avenue BURNS SET Waterway Selkirk Waters **Bay Street** Rock Bay District Upper Harbour Esquimalt Road September 19, 2014

Key Directions for Harbour

- Maintain the working harbour and marine-related industrial lands
- Improve public access to the Harbour and Gorge Waterway
- Capitalize on shoreline pathway expansion opportunities
- Enhance Cecelia Creek Watershed and sensitive shoreline areas
- Support development of a master plan for Gorge Road **Hospital Site**
- Seek to enhance the presence and heritage value of Point Ellice House
- Proposed park sites in general vicinity of Lotus Street/Gorge Road Hospital and Barclay Point

























Walkable

An urban village is a compact, walkable, area that allows people to meet their daily needs without a car.



Mixed-Use


Urban villages are places that include a mix of higher density residential developments, shopping and employment, gathering places, and other amenities and services.



Self-Contained

Urban villages are places where people can live, work and play all in the same geographic area.

Urban Villages and Town Centres



Small Urban Villages




Urban Villages and Town Centres







Town Centres



How will your input further the plan?

Phase 1: Key directions, issues and values

- Spring 2015
- Phase 1 engagement
- August 2015
- Council check-in

Phase 2: Create, test and refine options

• Fall 2015

Phase 2 engagement

Phase 3: Review Draft

- March 2016
- **Draft for Public Review**

Phase 4:
Present Draft to
Council

- August 2016
- **Draft for Council Review**

A diverse neighbourhood

































A diverse neighbourhood District of Saanich City of Victoria Tolmie Avenue Gorge BURNSIDE PLAN Hillside Avenue Waterway AREA Selkirk Waters **Bay Street** Upper Harbour Esquimalt Road September 19, 2014

A diverse neighbourhood District of Saanich City of Victoria Tolmie Avenu **Douglas Street** Corridor Gorge BURNSIDE PLAN Hillside Avenue Waterway AREA Selkirk Waters **Bay Street** Upper Harbour Esquimalt Road September 19, 2014

A diverse neighbourhood District of Saanich City of Victoria Tolmie Avenu **Douglas Street** Corridor Gorge Hillside Avenue BURNSIDE PLAN Waterway AREA Selkirk Waters Bay Street **Industrial and General Employment lands** Upper Harbour Esquimalt Road September 19, 2014

A diverse neighbourhood District of Saanich City of Victoria Tolmie Av **Douglas Street** Corridor Residential and Mixed **Use Areas** Gorge BURNSIDEPL Hillside Avenue Waterway AREA Selkirk Waters Bay Street **Industrial and General Employment lands** Upper Harbour Esquimalt Road September 19, 2014

People and households

- 6,000 people
- 2,800 households
- 49% single person hh (same as Victoria)
- 500 families with children
 - Of whom, 50% are single-parent families (Victoria: 42%)
- Half live west of Cecelia Ravine
- 63% rent (Victoria: 59%)
- 75% apartments or condos (Victoria: 68%)
- Median income: \$45,000 (same as Victoria)
- 9% aboriginal identity (Victoria 5%)































Business community

- 1,400 businesses
- 14,000 employees
- 75% of businesses have fewer than ten employees, but ...
- ☐ 65% of employees work for companies with more than 10
- □ 80% of Burnside's, and 12% of Victoria's property tax
- 1 in 3 businesses make, wholesale, transport, store or repair goods and equipment





























Industrial lands

- Low vacancies, desirable location
- ☐ 30% of region's industrial space is in Victoria
 - ☐ 45% of future industrial space demand will be in Core cities





























Previous Plans

- ☐ Burnside Neighbourhood Plan (1993)
- Victoria Harbour Plan (2001)
- Downtown Core Area Plan (2010)
- Official Community Plan (2012)
- David Foster Walkway Plan
- Cecelia Ravine Park Management Plan

Upcoming Plans

Parks Master Plan (Fall 2015)





















Questions



















What else in going on?

May 21, 4:30 – 6:30 pm

Community Conversation Gabriel Ross Furniture

May 24, 10:00 am – 3:00 pm

Selkirk Water Festival Booth and walkshops

Until May 31

Online Survey "Coffee on Us"

June 2, 4:30 – 6:00

Rock Bay Walkshop Store & Pembroke Street



















